
# A case study of ecosystem services rendered by Kelatha Wildlife Sanctuary for the local communities



30 July 2016



Location of Kelatha Wildlife Sanctuary



# **Contents**

1: Introduction:	8
2: Major Objectives:	9
3: Socio-biological Survey:	9
4: Survey Teams:	9
5: Survey Period	10
6: Kelatha Wildlife Sanctuary:	10
6.1: Location	10
6.2: Current Status of the Area	10
6.3: Current status of Management	10
7: Survey Findings	11
7.1: Socio-economic Team	11
7.1.1: Method of survey	11
7.1.2: Population Census	11
7.1.3: Wealth Ranking	11
7.1.4: Socio- status Assessment	11
7.1.5: Yearly Occupation of livelihoods of the communities	12
7.1.6: Monasteries inside the Sanctuary	12
7.1.7: General Information:	12
7.2: Avifauna Team	12
7.2.1: Method of Survey	12
7.2.2: Study Site I Winka village	12
7.2.3: Study site II Winka village	13
7.2.4: Study site III Mayangone Village	13
7.2.5: Study Site IV Kyibin and Taunggyi village	13
7.2.6: Habitat Utilization of Bird Species in Kelatha WS	13
7.3: Mammal Team	14
7.3.1: Method of survey	14
7.3.2: Mammal Species Recorded	15
7.3.3: Threats	15
7.4: Entomology Team	15
7.4.2: Method of survey	15
7.4.2.1: Use of Aerial Nets	15
7.4.2.2: Using Light Traps	16

7	7.4.3: Species Recorded	16
7	7.4.4: Threats	16
7	7.5: Herpetology Team	16
7	7.5.1: Method of survey	16
7	7.5.2: Species Recorded	17
7	7.5.3: Threats	17
7	7.6: Flora Team	17
7	7.6.1: Method of survey	17
7	7.6.2: Threats	18
8: E	valuation of Kelatha Wildlife Sanctuary	18
8	3.1: Evaluation by the survey team	18
8	3.2: Overall assessment	18
8	3.3: Threats endangering the long-term existence of the Sanctuary	20
9: 1	Recommendations	21
10:	Conclusion	22
	Annex (1)List of professional participants for socio-biological survey of Kelatha Wildlife Sanctuary	24
	Annex (2)List of population and households of (8) villages depending on the ecosystem servior of Kelatha Wildlife Sanctuary	
	Annex(3)List of classified wealth ranking categories of 8 villages depending on the ecosystem services of Kelatha Wildlife Sanctuary	
	Annex (4)Comparison of Food Surplus (A) and Deficient (D) categories for their Yearly Income and Expenditure of Ayetthima Village	
	Annex (5)List of monasteries falling within the parameter of Kelatha Wildlife Sanctuary	28
	Annex (6)Some information on ecosystem services dependency of 5 selected Monasteries within the parameter of the Sanctuary	29
	Annex (7) List of Bird species recorded in Kelatha Wildlife Sanctuary	30
	Annex (8)List of mammal species recorded in Kelatha Wildlife Sanctuary	38
	Annex(9)List of Butterflies, Beetles, Dragonflies and Damselflies recorded in Kelatha Wildlife Sanctuary	
	Annex (9)List of Butterflies, Beetles, Dragonflies and Damselflies recorded in Kelatha Wildlife Sanctuary	
	Annex (10)List of herpetofauna species found in Kelatha Wildlife Sanctuary	42
	Annex (11)List of tree species recorded in Kelatha Wildlife Sanctuary (Monasteries, Orchard, Natural Forest and Mixed Orchard+ Natural Forest)	
	Annex (12) List of commercially marketed fruits and leaves from Kelatha Wildlife Sanctuary .	

References:	48
Photo Corner	50
Survey Areas	63

**Acknowledgements:** 

This report could not be accomplished without the support, participation and cooperation of many

people. For this I wish to offer my deepest appreciation to the following persons:

We would like to thank Amatae Project (British Council) and the funder - Department of

International Development (DFID) who have made this possible.

To: My BANCA workmates, U Aung Kyaw Nyunt for leading the socio-economic team, Dr. Thiri Dae

Wei Aung for bird, U Tin Aung Tun for mammal, U Myint Kyaw Thura for herpetofauna, Daw Naing

Naing Win for entomology and U Toe Chit Hmu Paing for flora survey team.

To: U Nyi Nyi Soe (Staff Officer) Forest Department of Bilin Township for providing the information

of the Keltha Wildlife Sanctuary.

To: All supporting team members staff who worked tirelessly during the survey period of hot

summer months of March and May.

To: Dr. Thiri Dae Wei Aung and U Pyae Phyo Aung, Program Managers of BANCA, for compiling all

survey data and preparation for presentation.

To: All village communities around Kelatha Wildlife Sanctuary who helped and gave guidance in

carrying out the surveys in a successful and receptive way.

Finally to Hein Thura (Graphic Artist) of BANCA, for preparation of mapping design.

Although all of those people have contributed to the presentation of this report, I am solely

responsible for any errors, inconsistencies or omissions which may remain.

Saw Tun Khaing

**Executive Director** 

**BANCA** 

6

# A Case Study of ecosystem services rendered by Kelatha Wildlife Sanctuary for the local communities

#### Abstract

Biodiversity And Nature Conservation Association (BANCA) is focusing on Gulf of Mottama (GOM) since 2008 to establish this area as a future Ramsar Site of Myanmar. The establishment includes protection of globally and critically endangered Spoon-billed Sandpiper and thousands of northern wintering migrants and also for promotion of coastal communities for their training in protection, education awareness and livelihoods.

In the promotion of livelihood sector, BANCA has provided 8 earth-ponds for 8 villages in the coastal area in the form of livelihood development as the area is in crucial need of freshwater. However, the earth-ponds dried up in summer during which the communities had to expect donation of water from highland communities living around Kelatha Wildlife Sanctuary, where spring water abound all the year-round. Unused spring water is wasted particularly in Khitthit stream of Winka village, which is only three miles away from the coastal area.

The approach of sustainable supply of freshwater for coastal communities from Winka water source is the main concern of BANCA to carry out the socio-biological survey of Kelatha Wildlife Sanctuary. 6 professional teams were involved in the survey and the findings of each team is presented. Overall evaluation of these findings were again assessed and further overall findings and recommendations were made for the long-term existence of the Sanctuary and sustainable availability of fresh spring water for the coastal communities.

# A Case Study of ecosystem services rendered by Kelatha Wildlife Sanctuary for the local communities

## 1: Introduction:

As an affiliate of BirdLife International, BANCA has been endeavoring to develop Gulf of Mottama (Martaban) as a prospective Ramsar Site since 2008. This idea was conceptualized, by focusing first on sighting of a single species of water bird, Spoon-billed Sandpiper, a globally threatened and a wintering migrant from Siberian Russia. Due to the yearly census of birds in later years, more information could be gleaned from GoM, not only as the place of stop over for the highest number of wintering SBS, globally but also as a feeding ground of 100000-150000 migratory shore-birds from Northern Hemisphere. International interest grew more as the area is further known as one of the important East Asian-Australasian Flyway (EAAF) routes in Asia, including China, Korea, Thailand and Bangladesh.

As a result of this important role of GoM in global perspective, BANCA, with the financial and technical support of various international organizations, such as BirdLife International, RSPB, BTO,MOEJ,KNCF,RNJ,WWF,TEI,CEPF,LHF,BBC Wildlife Fund and WWT, initiated to play the leading role of establishing GoM as a Ramsar Site for Myanmar.

BANCA has already set up a base-station at Thein Ngu village in order to carry out the effective education and livelihood activities for the coastal communities. In future, it is planned to transform this site into an Education Center cum village library for local communities and a prospective source of tourism for bird enthusiasts of GoM and Kelatha Community-Led Sanctuary.

In the development process of Ramsar, BANCA put careful emphasis not only on safety of the birds but also uplifting the welfare and education awareness of the coastal communities of GoM. For protection measures of the site, Local Conservation Groups (LCGs) were formed and provided with education and awareness trainings and local school children and villagers were also provided with education and awareness training. For the development of livelihoods, coastal communication were provided with alternative earning facilities such as boats, and fishing nets in order to change their life style from bird hunting to fishing.

As freshwater availability is a crucial issue for the coastal communities whose village lands are virtually inundated by the seawater, BANCA has provided 8 rain water earth-ponds of size (100'x100') for 8 villages with proper hygienic facilities of fencing, buoyant timber platforms for bucketing and tree planting around the ponds. However, these earth-ponds dried up in summer months, during which the coastal communities had to expect donation of fresh water from the highland communities living around the Kelatha Wildlife Sanctuary where spring water abound all the year round.

This approach of sustainable supply of freshwater for the coastal communities is the major concern for BANCA to carry out the socio-biological survey of the Kelatha Wildlife Sanctuary.

# 2: Major Objectives:

- To tap surplus freshwater from Winka village springs inside the Sanctuary to freshwater deficit 3 coastal villages which fall within the proposed Ramsar Site of GoM.
- To study the richness in biodiversity of the protected area which had been established over 70 years ago.
- To study the socio-economic status of the surrounding communities in order to access the dependence of the community on the ecosystem services of the Sanctuary.
- To promote the management system of vegetation cover of the Sanctuary for the sustainable supply of water from the mountain streams and surface wells of the foothill communities of the Sanctuary.
- To promote GoM and Kelatha as an eco-tourism sites due to the presence of rich biodiversity and archeological sites which rekindle the region of once powerful nation of Mon Kingdom originated at Thuwunna Bhumi, around Kelatha and its environs.

# 3: Socio-biological Survey:

The project was initiated by BANCA and the funding was provided by Amatae of British Council. In order to get the permission to survey the Kelatha WS, the proposal was presented to the Director General of the Forest Department with letter BANCA/Request/003/2016 date 10.2.2016 and the permission was received with letter no. Uyin.Samaka/BANCA/1105/2016 dated 22.2.2016.

# 4: Survey Teams:

As presented in the proposal, the teams consist of (6) branches of professionals with (18) members. The following are the represented branches of professionals and the number of participants in each team:

Sr.No	Team	Members
1	Socio-economic	3
2	Avifauna	5
3	Entomology	3
4	Herpetology	2
5	Mammalogy	2
6	Flora	3

The detailed list of participants is given in Annex: (1).

# 5: Survey Period:

Depending on the work-load of each team, the survey period starts from 5 March 2016 to 30 June 2016. The longest period being the overall evaluation of the status of the Sanctuary undertaken by the Executive Director of BANCA.

# 6: Kelatha Wildlife Sanctuary:

#### 6.1: Location:

It is situated in Bilin Township, Mon State lying between N17° 13′, E 97° 07′. It is a small sanctuary whose boundaries are demarcated by a ringed road running all around the site. The ringed road is 14 miles in length and 8 miles was tarred and 6 miles section metalled. This was done in the past 15 years due mainly to the dedicated and relentless effort of the late Kyaikhti Saung Sayadaw, who has presided at Zokthok village, 7 miles away from Kelatha WS. It is 6 miles away from Kyaikhto to the nearest northwestern edge of Ayetthima village and 8.5 miles from Bilin to the southeastern edge of Taung Zun village.

Due to the existence of famous pagodas such as Buddha's sacred hair-enshrined Kelatha, Mya Thabiek, Kelathapha and Kyaik Dae Yon on the mountainous ranges, the area has become a popular tourism site, second to the Rock Pagoda of Kyaikhtiyo in Mon State. As Mount Kelatha is 1181' high at the edge of the Sittaung lowland valley, which also makes it as a seascape view point for further attraction of tourism.

#### 6.2: Current Status of the Area:

Kelatha is a small sanctuary of about 8.6 sqmiles (5548.473) areas which has been designated with the Ministerial Order (11/2016) dated 21.1.2016. The original area was 9.45 sq milesor 6048 acres as designated by the Forest Department Order (9/1942), dated 12.1.1942. Due to the degazetment of 44.81 acres for Prison Department housing complex and mining area 454.717 acres of Taung Zun quarry mine, the present area now stands at 5548.473 acres. Within this parameter, there are 134.227 acres of exclusion for religious entities such as Buddha's sacred hair-enshrined Kelatha, Kelathapha and Mya Thabeik pagoda complexes. There are also private orchard farms inside the Sanctuary, whose status, either legal or illegal encroachments are not clearly known. There is also no permanent boundary either demarcated with concrete pillars, timber posts or marked with cairns. The complexity of land ownership, tax collections of orchard farms and the occupation of individual orchard farms will be highlighted in later sections.

#### 6.3: Current status of Management:

Kelatha WS is currently under the management of the Forest Department (Proper) of Bilin Township, Mon State. The management of the Sanctuary is placed under the charge of an Area Ranger, two Forest Rangers and one Forester. With this few men-power, protection has been made and local communities surrounding the Sanctuary are sometimes provided with education awareness talks with the aim of wise use of the Sanctuary.

# 7: Survey Findings:

During the period of surveys from 5 March to 30 June 2016, each team has recorded the findings and the results are presented below:

#### 7.1: Socio-economic Team:

Socio-economic team led by U Aung Kyaw Nyunt with two professional members, conducted socio survey, covering 8 villages and 5 monasteries which fall inside the parameter of the sanctuary. The survey was started from 5 March to 2 April 2016 lasting for a period of 28 days.

#### 7.1.1: Method of survey:

In collection of socio data, the method is the systematic approach using "Community Based Natural Resource Management" (CBNRM) applying Participatory Rural Appraisal (PRA) tool which includes:

#### 7.1.2: Population Census:

Data collection for total population of each village which depends partly on the Sanctuary for food, water and forest products was started with the participation of the village community. With the cooperation of the 10 house gaungs and educated youths from each village, population census for that village was collected and recorded with the formatted forms as prescribed by BANCA.

List of population of 8 villages depending on the Sanctuary is given in Annex (2)

#### 7.1.3: Wealth Ranking:

Wealth Ranking of the above 8 villages was evaluated by classifying the communities into 4 categories based on the status of Food Surplus (A), Food Sufficient (B), Food Sometimes Deficient (C) and Food Insufficient (D) categories. These categories are not classified by survey staff but by village communities themselves. The staff play the role of the communicators and recorded the results on board papers displayed, in front of village the communities.

The open and free assessment was made by 5 selected women and 5 selected men including the respective authorities of each village.

List of classified wealth ranking categories for all villages is given in Annex (3).

#### 7.1.4: Socio- status Assessment:

After classification of 4 categories in Wealth Ranking, two households from (A) and (D) categories from each village were randomly selected for comparison and their status in details as regards possession of land, materials, employment and incomes were assessed. An example of detailed assessment for Ayetthima was given in Annex (4).

#### 7.1.5: Yearly Occupation of livelihoods of the communities:

This assessment was made together with the socio-status assessment gathering of the community. In the process, the community expressed their way of judgment for weather, planting time, working period and type of crops for their livelihoods.

#### 7.1.6: Monasteries inside the Sanctuary:

The team collected the number of monasteries within the parameter of the Sanctuary and (5) monasteries were randomly selected to get the information on how the monasteries are depending on the ecosystem services of the Sanctuary. Altogether, there are 101 monasteries in these 8 villages and out of this number, 47 fall inside and 54 outside the parameter of the Sanctuary. The list of 47 monasteries within the parameter of the Sanctuary is given in Annex (5).

In addition to this record, some socio information were recorded from 5 monasteries falling within the boundary as regards the dependency on the ecosystem services of the Sanctuary. The information is given in Annex (6).

#### 7.1.7: General Information:

In addition to the particular information as regards the population, households and living status of the communities around the Sanctuary, general information of transportation, education and health care were obtained by the interview of 3 knowledgeable respondents from each village.

#### 7.2: Avifauna Team:

The team was headed by Dr. Thiri Dae Wei Aung with 5 professionals as her team members, conducted bird survey starting from 5 to 9 March 2016.

#### 7.2.1: Method of Survey:

Prior to entering the Sanctuary, a total of 4 sites were divided, based on the information provided by Winka village community. Thus, entry points were selected at Winka, Taungyi, Kyibin and Mayangone, so that the whole Sanctuary be covered. The survey was carried out by using point transects and direct observations. It was conducted on foot with the aid of a GPS and local guide. Along each transect route, the type of forest and habitat were recorded. The type and number of calls were noted, if there are any calls or songs. The bamboo flute was used to attract the birds by owlet calls.

Field guide to the Birds of South-East Asia by Craig Robson 2014 was used for identification.

# 7.2.2: Study Site I Winka village:

The site is situated on the eastern side of Winka and also on the western site of the Sanctuary. The survey was carried out on 5 March 2016. Records of birds were done in the orchard farms, secondary forest and in the parameter of the village. A total of 77 individuals of 33 species were

recorded. The richest bird species is Asian Palm Swift and the poorest is Van Hasselt's Sun bird, Hooded Pitta and Brown-throated sunbird.

# 7.2.3: Study site II Winka village:

The site is situated on the western site of Winka and the western site of the Sanctuary. The survey was carried out on 6 March 2016. It was done in the orchard farm, secondary forest and within the parameter of the village. A total 126 individuals of 37 species were recorded. The richest bird species are Asian Palm Swift and Black-crested Bulbul and the poorest are Van Hasselt's Sun bird, Hooded Pitta and Brown-throated sunbird.

# 7.2.4: Study site III Mayangone Village:

The study site is situated in the northern part of the Sanctuary. The survey was carried out on 7 March 2016. It was done in the orchard farm, secondary forest and within the parameter of the village. A total of 102 individuals of 30 species were recorded. The richest species is Asian Palm Swift and the second richest being Black-crested Bulbul and Streak —eared Bulbul and the poorest are the Short-toed Snake-Eagle and Emerald Dove.

#### 7.2.5: Study Site IV Kyibin and Taunggyi village:

The study site is situated in the southern part of the Sanctuary. The survey was carried out on 8 March 2016. It was done in orchard farm, secondary forest and within the parameter of the village. A total number of 83 individuals of 24 species were recorded. The richest species are Amar Falcon, House Sparrow, House Crow and Jungle Myna and the poorest are Yellow-browed warbler, Yellow-bellied Warbler and Pond Heron.

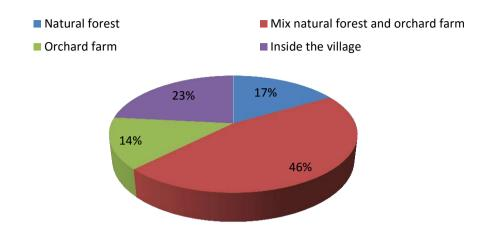
In concluding the avifauna survey, from all 4 sites a total of 396 individual birds comprising 69 species were recorded from Kelatha Wildlife Sanctuary. The summarized list of bird species is given in Annex (7).

#### 7.2.6: Habitat Utilization of Bird Species in Kelatha WS:

The team also studied the habitat utilization of bird species in all 4 sites of Kelatha WS and found that 46 percent was recorded in mixed natural forest and orchard farm and the poorest 14 percent in orchard farm. Therefore, mixed natural forest and orchard farm is the optimum habitat for all bird species in the Sanctuary.

Habitat utilization of bird species in Kelatha Wildlife Sanctuary can be seen in the graph and pie diagram below:

#### Habitat Utilization of bird species in Kelatha Wildlife Sanctuary



#### Species composition 140 120 100 80 60 ■ No. of species 40 ■ No. of individual 20 0 Winka (East) Winka (West) Mayangone Kyi Pin & Taung gyi Study sites

#### 7.3: Mammal Team:

The team was headed by U Tin Aung Tun with one professional as his member and conducted mammal survey from 5 to 9 March 2016.

### 7.3.1: Method of survey:

Site selection was made with reference to satellite images and consultation of suitable area for mammal tracks and signs with the local people in Winka village. The team collected and recorded animal tracks and signs in a systematic manner. Two methods, direct and indirect surveys were used. Direct survey method includes direct sightings and hearings. Indirect survey includes observation of tracts and signs. The survey was mainly conducted on the jungle paths and animal trails. The interview surveys were also conducted in Winka, Taung Zun, Kyibin and Taungalay villages.

In addition, 4 small traps were set up during the survey period. The mammals were identified with the reference of Charles M.Francis (2008) and Tin Than and John W.K Parr (undated). All data on the presence and relative abundance of mammal species were compiled. Status of mammals were categorized using the IUCN categorization (2015).

#### 7.3.2: Mammal Species Recorded:

A total of 17 mammal species of 15 genera belonging to 14 families under 6 orders were recorded during the survey. Seven species were directly sighted and the rest were recorded by using tracks and signs and interview survey method.

In assessing the conservation status of the recorded species one is classified as Critically Endangered Pangolin species (*Manis spp*) and three are classified as Vulnerable under the criteria of IUCN Red List (IUCN-2015). Those are Asian Slow Loris (*Nycticebus bengalensis*), Northern Pig-tailed Macaque (*Macaca leonine*) and Sambur (*Rusa unicolor*). List of mammals species recorded is given in Annex(8).

#### 7.3.3: Threats:

Kelatha WS is virtually covered with private orchard farms and Buddhist monasteries and natural forests have been gradually transformed into man-made tree farms. On the other hand, the Sanctuary is encircled by many villages and the communities are heavily depending on the Sanctuary for water, food, timber, fuel wood, charcoal and non-timber forest products. In addition, hunting pressure is one of the main threats to wildlife species especially Barking Deer and Civet species. The community from Taungalay village involves more than any other villages in wiping out wildlife species from the sanctuary.

About 20 meter long nylon nets were used for hunting. Wildlife was driven by several people with the assistance of hunting dogs and thus wiping out both large and small mammals. The other signs of threats are the practice of charcoal burning, the presence of two quarries, one is Rock Well Mine near Taungalay and the other is Taung Zun Prison Department Mine, at the foot of Kyaik Daeyon Pagoda, in the south-eastern part of the Sanctuary.

#### 7.4: Entomology Team:

Prior to entering the Sanctuary, meeting and discussion were made with the community of Winka village in order to select the entry points for the survey. Based on the suggestion and led by a local guide, the survey trail was taken from Winka to Mount Kelatha, Mya Thabeik Taung and Mount Kyaung Taya, Kyar Taya, on foot on the first day. On the second day, the trail was taken from Mayangone village to Nat Hmyar Taung and Mount Wae Ponla on foot. On the third day, the trail was taken to Kyibin and Kin villages on foot.

#### 7.4.2: Method of survey:

#### 7.4.2.1: Use of Aerial Nets:

Applying the standard method, it was conducted randomly around the survey area and along the trails or pathways. Identification of Butterfly species was made directly in the field. If the encountered butterfly species were unable to identify directly in the field, they were collected by using long-handled aerial nets.

At the camp, the collected specimens were studied for their morphological characters, such as patterns, spots, stripes and colors. The mouth parts were carefully examined and the body and wing length measured. The specimens were photographed for photo record. After that, the species were released back into the original habitat.

Unidentified species were kept separately in the triangle envelopes and the date of the collection and the location of the collected points (GPS) were recorded on the envelopes. All separated envelopes were preserved in the air-tight plastic containers to avoid humidity and also put mothball inside to prevent from the growth of moulds.

#### 7.4.2.2: Using Light Traps:

Light traps were used to collect moth, beetle and other night-flying insects. Many night-flying insects attracted towards light, particularly at the end of the spectrum. Insects attracted to can be caught using a net or inside a collecting container. Catchers can be screwed by positioning the light beside a white wall next to or above the white sheet.

### 7.4.3: Species Recorded:

A total of 91 species of insects were recorded in the study area. That includes 72 species of butterfly, 12 species of beetle and 7 species of dragonflies and damselflies. There is no threatened species of IUCN Red List (2015). Myanmar has 6 rarest species of butterflies but only one species, Golden Birdwing was found in this area. List of Butterflies, Beetles, Dragonflies and Damselflies recorded are given in Annex (9).

#### 7.4.4: Threats:

Insect habitat destruction occurs due mainly to logging and encroachment of orchard farming. Production of charcoal by felling trees particularly using chain-saws are the main threats of the insects in Kelatha WS.

#### 7.5: Herpetology Team:

The team was headed by U Myint Kyaw Thura with 1 professional as his team member, conducted herpetology survey in the Sanctuary from 5 to 9 March 2016.

#### 7.5.1: Method of survey:

Prior to entering the Sanctuary, meeting and discussion were made with the community of Winka village, to set the entry points for the survey. Based on the suggestion and led by a local guide, the trail was taken on 3 sites. The first is the forested area near Winka village around Man Ku Taung, Kelatha Taung and Mya Thabeik Taung. The second is the forested area near Ywa Tan Shay village around Nat Hmyar Taung, Linlunpin Taung and Wae Ponla Taung. The third is the forested area near Kyibin village around Myat Min Chaung.

Field survey was conducted randomly by walking along the forest trails around the mountains, streams, foot hills of the selected area where there was the prospective habitat for herpeto-faunas. Surveys were made twice a day, one in daytime and another in nighttime. Scanning among trees,

holes in ground, digging through leaf litter, turning logs and stones near the streams were done for visual encounters. Diurnal walks were carried out for live sighting of these species and pictures taken simultaneously using a Cannon Camera. The collected localities were recorded with GPS. Their morphometric characters and measurement of each specimen were recorded, such as size, shape, pattern, spot, stripe, color and body length in the data sheets. The specimens were measured for the analysis as snout vent length (SVL) using measuring tape. Identification was carried out according to the methods described in the attached references.

## 7.5.2: Species Recorded:

During the survey, 14 herpetofauna species were recorded, comprising 6 species of amphibian and 8 species of reptile. Among the reptiles, there are 6 species of lizard and 1 species of snake. The recorded snake was non-poisonous. List of species recorded is given in Annex (10).

#### 7.5.3: Threats:

The threats for the wildlife sanctuary and herpetofauna is mainly due to various forms encroachments such as establishment of monasteries, orchard farms and human inhabitation, illegal logging, charcoal burning and granite mining practices within the boundary of the sanctuary.

Moreover, some of the local inhabitants prefer species of amphibians and reptiles as food, more than any other wild animals. Some locals have been eating even skinks. Therefore, amphibians and reptiles are always under threat in the area.

#### 7.6: Flora Team:

The team was headed by U Toe Chit Hmu Paing with 2 foresters as his members from Bilin Township, conducted flora survey from 5 to 14 March 2016.

#### 7.6.1: Method of survey:

Based on the information from the local community, the team decided to cover the area in 4 sectors. The first, is to survey in the natural forest, if there is any natural forest left. The second is the orchard farmland, the third is the natural forest mixed with the orchard farm land and the fourth is the monastery all of which fall within the parameter of the Sanctuary. All 4 sector-wise surveys were carried out in each village, where socio-survey team has ear-marked for the collection of socio-data.

Flora team picked up 7 villages leaving Kyibin village due to time constraint. After identifying 4 sectors, in each village, a quadrant of size (20mx20m) was marked in each sector, at the center of which, GPS position was taken. All trees with a minimum GBH diameter 6 cm and above within the quadrant were measured with a diameter tape and recorded together with their respective heights. The heights were measured using a clinometer. Undergrowth of bamboos, rattan and medicinal plants were also counted only in numbers. The same principle was applied for each sector covering a total of 28 quadrants within a survey period of 28 days.

Altogether, (3271) number of trees and (98) species were recorded from all quadrants. The list is given in Annex (11).

#### 7.6.2: Threats:

The threat for the wildlife sanctuary and its flora is mainly due to the encroachment of orchard farms, mining of individual orchard farmer as well as the government allotted mining quarries for Prison Department and Private Company. Logging, charcoal burning and increased use of chain-saws by the orchard farmers also pose as the serious threats for the long-term existence of the sanctuary.

# 8: Evaluation of Kelatha Wildlife Sanctuary:

### 8.1: Evaluation by the survey team:

Based on the findings of 6 professional teams, general evaluation of the Sanctuary can be made as under:

- From the Socio-economic study, it is found from the wealth ranking status that among all eight villages assessed so far, Pauktaw and Kyibin villages are the poorest, where surplus households are few, only 5 and 2, and deficient households percentage stand highest with 82.14 and 65.57% respectively. (Refer annex 3)
- When compare the socio-economic status of surplus and deficient household in each village, it is also found a big gap of income and expenditure. This can be seen in the sample village of Ayetthima. (Refer Annex 4).
- The team also found that almost all of the communities depend on Kelatha as their source of water, either from spring or surface well or livelihood from orchard produce, timber and fuel wood.
- From the Bird survey, it is indicated that the bird species and population are still in satisfactory condition, although the survey has to be carried out in summer months. It is expected to find and record more in winter season when migrant are coming back.
- From the Entomology team, as they found only one rarest species, they are a bit concerned about the threats of logging and charcoal burning practiced by orchard farmers.
- Herpetology team recorded very few reptiles and amphibians and they are also worried about long-term survival of species as some of the local communities are bent on eating skinks.
- Mammal team found only few species of small mammal due to the hunting pressure of using traps, nylon nets and hunting dogs.
- Flora team found that the vegetation cover is completely intact but the communities claim that, virtually all land inside the Sanctuary belong to orchard farmers and monasteries.

#### 8.2: Overall assessment:

- Kelatha is a small Sanctuary whose name is recognized as a religious connection with Buddha's sacred hair-enshrined Kelatha pagoda built on Mount Keletha for many generations ago.
- From aerial view, the vegetation cover of the Sanctuary is completely intact, but on ground, pure natural forest as a core zone is virtually non-existent due to the occupation of Buddhist monasteries and private orchard farms.

- The original vegetation is the typical evergreen forest, dominated by Dipterocarpus turbinatus, whose remnants can still be seen all around the Sanctuary.
- The Sanctuary's land ownership belongs to Forest Department. However, there is no distinct boundary demarcation on ground. It is given on map with Mapanya references but not with GPS. There are no demarcation signs traditionally marked with wooden pillars, concrete posts or cairns. The communities living in or around the Sanctuary used to say that the Sanctuary boundary runs 200' inside from the edge of ringed road boundary.
- The Forest Department of Bilin Township has appointed 3 forest staff to manage the Sanctuary.
- As the whole land area of the Sanctuary is in the hands of the orchard farmers and the
  presiding monks, encroachment or destruction from outside sources are checked and the
  status quo of the evergreen vegetation is maintained to some extent.
- However, these evergreen vegetation are not in their true nature, but mostly manipulated by human inhabitants surrounding with or within the parameter of the Sanctuary. This also indicates that the whole area is occupied by Buddhist monasteries and orchard farms belonging to the communities from 7 villages in the foothills of the Sanctuary who are depending mainly on the ecosystem services rendered by Kelatha WS.
- So the evergreen nature of the Sanctuary is not strictly governed by law, but by the common interests of the orchard farm owners, and presiding monks among themselves.
- Orchard farmers used to traditionally demarcated their farm land boundaries either with granite boulders or with big trees.
- Although the whole land area of the Sanctuary is dotted with granite rock boulders, the lateritic red soil is fertile due to better porosity for roots and optimum precipitation for growing fruit trees.
- Orchard farmers depend heavily on fruit trees for their living. From the Sanctuary nearly 20 species of fruit trees and leaves are commercially marketed. The consumer zones are Yangon and Kyaikhto where the fruits area sold as fresh or preserved delicacy. The list of commercial fruits and leaves produced from the Sanctuary area is given in Annex (12).
- Discovery of Thaw ka-gyi tree, Amherstia nobilis in orchard farmers-owned natural forest of
  the Sanctuary, which is regarded as extant species in its native habitat of Tanintharyi Range.
  It is endemic to Myanmar, mostly found only as the cultivated plant in the city of Yangon. In
  order to raise the interest on Thaw ka-gyi, the background story of this endemic flowering
  tree is presented and attached in a separate sheet.
- Due to the inclusion of Mountain ranges in the Sanctuary and facing openly to the vast lowland plains of the GOM, the precipitation is high and these ranges become the sources of numerous springs for water supply. And the presence of well-covered forests either natural or manipulated, surface wells around the foothills are also filled with ground water. As such some spring water are not generally used, and they become wasted and unused, particularly in Winka village area.
- Due to the inundation of sea-water in coastal area, only 3 miles away from the source of spring water, freshwater scarcity is a serious problem that has to be faced by the communities, particularly in summer seasons. It has become a regular pattern of coastal communities to wait for the water donors from the highland areas of Kelatha area.

- In addition to the natural landscape beauty of the Sanctuary, the area also possesses the historic archeological site of Thuwunna Bhumi, Mon capital dated back earlier than Bagan and almost comparable to Pyu culture of World Heritage fame.
- This area has also another controversial site of Kin village, whether King Alaung Phaya's grave site existed or not during his retreat from battle of Ayudhaya in Thailand.
- Due to the balanced coexistence of human and nature in the area, Kelatha WS can be treated as a unique Sanctuary among 47 protected areas of the country. This Sanctuary can even be termed as a "Community-led Wildlife Sanctuary of Myanmar".
- Being a Sanctuary, it is clear that ownership of the land belongs to Forest Department. But
  the land is saturated with Buddhist monasteries and private orchard farms, whose status,
  either legal or illegal encroachments are not clearly known.
- Private orchard farmers, when asked, always showed payment slips of Land Records
   Department to verify their legality of ownership inside the Sanctuary.
- It is also an accepted fact that if the Sanctuary is managed by the focal stake holder alone, law enforcement will be not effective enough and the current situation of check and balance will be lost, leading to degeneration of the green landscape.
- Private orchard farmers also express their willingness to pay less payment tax with Form 7 of Land Records, which is flexible enough to sell, transfer or inheritable property.

#### 8.3: Threats endangering the long-term existence of the Sanctuary:

Although the status of the Sanctuary for the long-term existence is in a favorable position, the incidence of threats is not without perfection. The followings are some, which should be tackled with proper approach and understanding of all communities depending on the ecosystem services of the Sanctuary.

- Although, the Sanctuary is small and saturated with orchards and human settlements, there
  is still the presence of hunting for small mammals and herpetofauna, particularly from
  Taungalay Community. During the mammal survey, evidence of hunting using nylon nets,
  dogs, and traps for capturing small mammals are recorded.
- Being presumed as their owned land, individual orchard farmers practice extraction of granite rocks, and soil for commercial purposes.
- The same presumption as logging and charcoal burning when the orchard land is cleared for crop pattern change or to supply the demand of sawn timber from the saw-mills nearby the Sanctuary.
- In the act of crop pattern changes, old original fruiting trees were cleared to replace with short-term and high-price yielding crops, such as rubber when its price are high and drumsticks, which fruits within a short period of 2 to 3 years compared to 7 to 8 years of Mayan and Duyin.
- The presence of saw mills around the Sanctuary is also an issue for the healthy nature of the Sanctuary. Although the owners are claiming to get the raw materials from faraway mountains, it cannot be ruled out from the source of the nearby Sanctuary.

- Due to the sea erosion in the coastal area, there is an influx of orchard farmers in the Sanctuary for house dwelling and farming livelihoods with the financial support of the younger workers who worked in Thailand.
- According to the information given by the village head of Kinywa, about 300 young people from his village alone were in Thailand, seeking job opportunities. Naturally they send back money and the parents try to buy orchard land for investment.
- The other modern threat is the recent practice of using chain-saws, which is commonly known as "Sting" in the area.
- Of all threats, the most serious one is the presence of big scale commercial mine of Rock Well, private mine near Taungalay village and Prison Department mine of the Government in Taung Zun village where all quarries fall inside the Sanctuary. The impact of mining effect not only the religious entities of Kelatha but also the growth and yield of fruiting trees and most importantly for the sustainable flow of spring water. This year, impact is more pronounced due to the incidence of Al Nino. Water supply recedes very early in March and April.

#### 9: Recommendations:

Kelatha Wildlife Sanctuary is small in size compared to most of the other protected areas of Myanmar. Although the size is small, ecosystem service that is providing for the communities is heavy. As such, the Sanctuary should be managed putting emphasis on:

- Raising education awareness of the local communities on the values of ecosystem services that the Sanctuary is providing for them.
- Although the Sanctuary is virtually occupied by private Orchard farms and monasteries, the specific boundary be demarcated with durable and visible boundary posts, so that community can easily recognize the definite line between the community and the focal stakeholder, Forest Department.
- Mining of granite and extraction of soil by individual house-holders from commercial interest should be prohibited.
- Felling of trees, either fruit bearing or construction timber trees should be prohibited if it is meant for commercial purposes.
- Hunting of any kind of wild animals should be prevented either by providing education awareness or enforcing law for the protection of wildlife by the Forest Department.
- Specific protection should be encouraged for the local people about the cultural value of Thaw ka-gyi (Amhersta nobilis) or "Pride of Burma" endemic and extant species' refuge for Myanmar which can only be found in natural state in Kelatha WS.
- As extant species of Thaw ka-gyi and other unidentifiable tree and medicinal plants are found in the Sanctuary, a Botanical Survey with the participation of University academics should be attempted. This sort of survey or research can be initiated either by BANCA or any other NGO with the support of international or local donors.
- Due to the presence of religious entities, such as Kelatha, Buddhist's hair-enshrined pagoda, ancient archiological sites of Thuwunna Bhumi and the controversial grave site of King Alaungphaya at Kin village in combination with the development of Ramsar Site of GoM,

- Kelatha has a great potential to attract ecotourism for Mon State. Hence, systematic management of Kelatha WS be made for the long-term existence.
- Due to the balance co-existence of human and nature in the Sanctuary, management of the area should not be handled by the focal stakeholder or any other branch of institution. It should be cared under the combined management of a CBO, whose members should be represented by heads of the villages, conservation minded individuals of the local community and related institutional heads of Bilin Township and Sangha bodies of Kelatha, who are benefitting from the ecosystem services of the Sanctuary.
- In doing so, BANCA will take initiative for the establishment of CBO, so that it will officially be recognized by the authorities of Mon State. Then only, the CBO can help official networking capability to work either with BANCA or any other NGOs including INGO and international organizations. The name of the organization is suggested as "Kelatha Forever" or (Kelatha Htawara) in Myanmar. In the current situation, this form of co-management system will be the only suitable means of approach for the long-term existence of the Sanctuary.

#### 10: Conclusion:

Kelatha WS is a unique area, among all 47 protected areas of Myanmar, where man and nature coexists together and shows and example of the ecosystem services rendered by nature for men. This case study can pinpoint only for the ecosystem services in general and cannot be measured the actual ecosystem service values. In order to measure the values, will call for time, financial and technical support together with international expertise.

#### Thaw Ka-gyi (Amherstia nobilis)

Amherstia nobilis (Myanmar: Thaw ka-gyi), a single endemic species of Myanmar where it can be found in its natural habitats of Martaban, Tenasserim and Malacca (Hooker 1879). Now, it is generally accepted that the species is extant because no one is reported to find it in the natural habitat so far.

However, during the ecosystem services survey of Kelatha Wildlife Sanctuary, carried out by BANCA, the species was surprisingly found in its natural habitat of Khithit stream of Winka village.

In order to report its first finding to the focal institution and contribute the enhancement of conservation and the interest of this species by the general public, the following piece of information is presented.

#### Amherstia

Amherstia nobilis, so unique as a flowering tree that it is coined with different names: The Pride of Burma, Orchid Tree, Tree of Heaven, Queen of the Flowering Tree and Lady Amherst's Pheasant. The scientific name was commemorated in honor of Lady Amherst and her daughter Sarah during the time of British rule in Myanmar.

#### **Description:**

The extravagant flowers are seen hanging from the long inflorescence, or flower stalk, which is a bright crimson red at the end. There are 5 petals although 2 of these are of unequal size. These petals are also crimson, the two medium sized petals is broad and fan-shaped with a wavy upper margin and a yellow triangle of color extending from the lip down into the flower. The compound leaf bear 6-8 large leaflets, these are broadly oblong in shape and are pallid underneath.

Pod large, flat, almost woody, dehiscent. Seeds large, round-oblong and compressed.

Note: Adapted from Wikipedia and Flora of British Burma (1879)





Kingdom: Plantae

Order: Fabales

Family: Fabaceae

Sub-family: Caesalpinioideae

Binomial name: Amherstia nobilis Wall.

# Annex (1): List of professional participants for socio-biological survey of Kelatha Wildlife Sanctuary

#### 1. Socio Team:

Sr.No	Name	Profession	Representative Organization	Remarks		
1.	U Aung Kyaw Nyunt	B.Sc (Maths)	BANCA	Team Leader		
2.	U Htet Phyo Naung	B.Sc (Forestry)	BANCA	Member		
3.	U Thaw Phyoe Shwe	B.Sc (Geology)	BANCA	Member		

# 2.Ornithology Team:

Sr.No	Name	Profession	Representative Organization	Remarks
1.	Dr.Thiri Dae Wei Aung	Ph.D (Zoology)	BANCA	Team Leader
2.	Daw Thiri Sandar Zaw	B.Sc (Zoology)	BANCA	Member
3.	U Min Thein	B.Sc (Zoology)	Freelance	Member
4.	U Aung Myint Tun	M.Sc (Marine Science)	Freelance	Member
5.	Daw Tin Nwe Latt	M.Sc (Wildlife Science)	Freelance	Member

# 3.Herpetology Team:

Sr.No	Name	Profession	Representative Organization	Remarks	
1.	U Myint Kyaw Thura	M.Sc (Zoology)	Freelance	Team Leader	
2.	U Nay Myo Win	B.Sc (Zoology)	Freelance	Member	

# 4.Entomology Team:

Sr.No	Name	Profession	Representative Organization	Remarks		
1.	Daw Naing Naing Win	M.Sc (Zoology)	MEI	Team Leader		
2.	U Kyaw Naing Oo	B.Sc (Zoology)	Freelance	Member		
3.	Daw Thin Thiri Aung	B.Sc (Forestry)	BANCA	Member		
	-					

# 5.Mammalogy Team:

Sr.No	Name	Profession	Representative Organization	Remarks		
1.	U Tin Aung Tun	B.A (Geography)	BANCA	Team Leader		
2.	U Thaw Zin	Higher Education	Freelance	Member		

# **6.Foresrty Team:**

Sr.No	Name	Profession	Representative Organization	Remarks		
1.	U Toe Chit Hmu Paing	B.Sc (Forestry)	BANCA	Team Leader		
2.	U Aung Myo	Forester	Forest DEPT (Bilin)	Member		
3.	U Aung Thein	Forester	Forest DEPT (Bilin)	Member		

Annex (2): List of population and households of (8) villages depending on the ecosystem services of Kelatha Wildlife Sanctuary

					Population								
Sr.No	Village	Houses	Households	;	> 18 years		< 18 years			Total			Remarks
				M	F	Total	M	F	Total	M	F	Total	
1	Mayangone V.T	456	456	748	775	1523	248	253	501	996	1028	2024	
2	Ayetthima	456	456	853	866	1719	418	399	817	1271	1265	2536	Although there area
3	Winka	1303	1303	1731	1889	3620	1065	1054	2119	2796	2943	5739	village tracks with many
4	Taunggyi	467	467	833	904	1737	272	304	576	1105	1208	2313	villages, only those villages which depend on
5	Kinywa	837	837	805	726	1531	272	312	584	1077	1038	2115	ecosystem services of
6	Pauktaw V.T	1484	1484	2727	2947	820	789	1609	2398	3547	3736	7283	Kelatha WS are selected
7	Taung Zun V.T	458	458	796	994	1790	314	266	580	1110	1260	2370	and included in survey data.
8	Kyibin	134	134	247	252	499	100	96	196	347	348	695	3443.
	Total	5595	5595	8740	9353	13239	3478	4293	7771	12249	12826	25075	

Annex(3): List of classified wealth ranking categories of 8 villages depending on the ecosystem services of Kelatha Wildlife Sanctuary

			Village						Status of fo				
Sr. No	Village	Area in acres	House	Households	Р	Population 5		Surplus	Sufficient	Sometime Deficient		Total	Deficient (%)
					M	F	Total						
1	Mayangone	3823	456	456	996	1028	2024	26	75	109	246	456	53.94
2	Ayetthima	4614	456	456	1271	1265	2536	11	37	194	323	565	57.16
3	Winka	15932	1303	1303	2796	2943	5739	67	213	330	693	1303	53.18
4	Taunggyi	1320	467	467	1105	1208	2313	9	26	181	251	467	53.74
5	Kinywa	3356	837	837	1077	1038	2115	11	43	314	469	837	56.03
6	Pauktaw	12285	1484	1484	3547	3736	7283	5	29	231	1219	1484	82.14
7	Taung Zun	237	458	458	1110	1260	2370	67	117	161	113	458	24.67
8	Kyibin	32	134	134	347	348	695	2	9	35	88	134	65.57
	Total		5595	5595	12249	12826	25075	198	549	1555	3402	5704	59.64

Annex (4): Comparison of Food Surplus (A) and Deficient (D) categories for their Yearly Income and Expenditure of Ayetthima Village

	Surplus Householder: U Than Oo											
Sr.no	Type of work/business (For Income)	Income	Expenditure	Expenditure	Balance							
1	Sales of Paddy: 325 baskets x 6000 MMK	1950000	Food: 30 days x 12 months x 2500	900000								
2	Sales of bean: 90 baskets x35000 MMK	3150000	Clothing : For all families:	50000								
3	Sales of Mayan fruits: 120 Vissx 1000MMK	120000	Donation for religious affairs:	100000								
4	Sales of Mango fruits: 1000 x 100 MMK	100000	Wedding and birthdays etc:	150000								
5	Sales of Kyetmauk fruits: 25000x0.35 MMK	8750	Funereal occasion support:	50000								
6	Financial support from daughters from Thailand	Agriculture expenses, labour for harvesting	1600000									
7			Transport, travelling cost, oil for motorbike	120000								
8			Communication phone:	36000								
9			Betel, cheroot and coffee etc:	50000								
10			Personal Hygiene:	15000								
	Total	6628750		3071000	3557750							
		Deficient Househo	lder: Daw San Myint									
	Type of work/business (For Income)	Income	Expenditure									
1	Rice field work :30 days x 5000 MMK (Harvesting)	150000	Food: 30 days x 12 months x 3000 MMK	1080000								
2	Rice planting 30 days x 2000 MMK (Moonson work)	60000	Health care:	120000								
3	Income by son-in-law 12 months x 20 daysx5000MMK	1200000	Clothing:	50000								
			Donation for Religious affairs:	30000								
			Wedding, birthdays etc:	10000								
			Funereal occasion support:	10000								
			Transportation, travels:	3000								
			Cheroot, betel, coffee:	10000								
			Personal Hygiene:	10000								
			Miscellaneous :	30000								
	Total	1410000		1353000	57000							

Annex (5): List of monasteries falling within the parameter of Kelatha Wildlife Sanctuary

Sr.No	Village	Monasteries inside the Sanctuary	Remarks
1	Winka	1. Mya Thabeik	
		2. Kyataya	
		3.Kyaung taya	
		4.Sin Kyaung	
		5.Khit Thit Maha Theikpan	
		6.Thein Gone	
		7.Thanni Thukha	
2	Ayetthima	1.Wae Ponla	
		2.Mya Thein Tan	
		3.Kyauk Htaung	
		4.Tha bye Kan	
		5.Kyauk Set	
		6.Taung Kyaung	
		7.Nay Thuyein	
		8.Thukha Kari	
		9.Mingala Shae <sup>-</sup>	
3	Mayangone	1.Phaya Lay Yetagon Mountain	
		2.Nat Hmyar Taung	-
		3.Win Kabaw	
		4.Nget Thaik Kyaung	
		5.Thein Oo	
4	Taunggyi	1.Panntaw Myaing	
		2.Kelatha	
		3.Kelathapha	
5	Kyinywa	1.Kyungale	
		2.Phayalae	
		3.Yetagon	
		4.Sidawgone	
6	Kyibin	1.Shwe Pyi Aye	
7	Taung Zun	1.Pann Tanaw	
		2.Thawka Myaung	
		3.Mani Zayon	
		4.Dama Duta	
		5.Thaphan Cho	
		6.Mingun Mamauk	
		7.Wiwayka Watta	
		8.Seint San Myaung	
		9.Shwe Zedi	
		10.Phaya Koesu	
		11.Kyaik Daeyon	
8	Pauktaw	1.Pathein Zetawun Tawya	
		2. Thumana Thiri	
		3. Letpan Kayung	

	4. Phaung Taw Oo	
	5. Kyaik Daeyon	
	6. Hnit Htut Kyaung	
	7. Kyet Min Taung	

Annex (6): Some information on ecosystem services dependency of 5 selected Monasteries within the parameter of the Sanctuary

Sr.No	Monastery	Acres	ar ished	jistered			Ava	ailable	e Natı	ural R	esour	ces		
	,	Area in Acres	Year established	Year Registered	Water	Fuel	Thayat	Mayan	Danyin	Duyin	Peinne	Nanat	Kanzoe	Mingut
1	Wae Ponla	30	1926	-	٧	٧	٧	٧	٧	٧	٧	-	-	-
2	Nat Hmyar Taung	6	2000	-	٧	٧	٧	٧	-	٧	٧	-	•	-
3	Khitthit Maha Theikpan	2	1916	-	٧	٧	-	٧	٧	-	٧	-	1	-
4	Thawka Myaung	20	1925	1925	٧	٧	٧	٧	٧	٧	٧	٧	٧	٧
5	Pathein Zetawun Tawya	10	1916	-	٧	٧	٧	٧	-	٧	٧	-	-	-

- Pathein Zetawun has grown rubber, teak, mahogany, kaungmu and Thingan.
- Thawka Myaung is well forested better than a good natural forest. The name of the monastery is known because of Thawkalay Flowering trees in the campus.

# Annex (7): List of Bird species recorded in Kelatha Wildlife Sanctuary

Family name	No.	Common New Name	Scientific name	Local Name	IUCN status	Population	Habitat
PHASIANIDAE: PHASIANINAE: Pheasants & junglefowl	1	Red Junglefowl	Gallus gallus	တောကြက်	LC	1	Orchard farm
ARDEIDAE: ARIDEINAE: Herons & egrets	2	? Pond Heron	Ardeola spp.	ဗျိုင်းအောက်	LC	1	Inside the village
	3	Little Egret	Egretta garzetta	ဗျိုင်း	LC	1	Inside the village
FALCONIDAE: FALCONINAE: Falcons	4	Amur Falcon	Falco amurensis	သိမ်း	LC	20	Inside the village
FALCONIDAE: ACCIPITRINAE: Hawks, eagles & allies	5	Himalayan Buzzard	Buteo burmanicus	သိမ်း	LC	1	Orchard farm
	6	Oriental Honey-Buzzard	Pernis ptilorhynchus	သိမ်း	LC	4	Orchard farm
	7	Short-toed Snake-Eagle	Circaetus gallicus	သိမ်းငှက်	LC	2	Mixed natural forest and orchard farm
	8	Eurasian Sparrowhawk	Accipiter nisus		LC	1	Orchard farm
	9	Black Kite	Milvus migrans	<b>8</b> \$	LC	2	Orchard farm, mixed natural forest and orchard farm
	10	Shikra	Accipiter badius	ချိုးသိမ်း။သိမ်း။	LC	4	Orchard farm

COLUMBINAE: Typical pigeons & doves	11	Spotted Dove	Strepiopelia chinesnsi	<b>ချိုးလည်</b> ပြောက်	LC	2	In the village and natural forest
	12	Emerald Dove	Chalcophaps indica	ချိုးစိမ်း	LC	1	Mixed natural forest and orchard farm
COLUMBIDAE: TRERONINAE: Green- pigeons, imperial- pigeons & allies	13	Thick-billed Green-Pigeon	Treon curvirostra	နှုတ်သီးထူငူ	LC	12	Natural forest
	14	Ashy-headed Green - Pigeon	Treon phayrei	ဘုမတီး	NT	6	Inside the village
PSITTACIDAE: PSITTACINAE: Parrots & parakeets	15	Red-breasted Parakeet	Psittacula alexandri	ကြက်တူရွေး	NT	1	Mixed natural forest and orchard farm
CUCULIDAE: PHAENICOPHAEINAE: Malkohas & allies	16	Green-billed Malkoha	Rhopodytes tristis	ဝါဖလေး	LC	3	Natural Forest
CUCULIDAE: CENTROPODINAE: Coucals	17	Greater Coucal	Centropus sinensis	ဘုတ်ကြီး	LC	1	Natural forest
APODIAE: APODINAE: Typical swifts	18	Asian Palm-Swift	Cypsiurus balas	ပျံလွှား	LC	73	Mixed natural forest and orchard farm
MEROPIDAE: Bee- eaters	19	Chestnut-headed Bee- eater	Mecops leschenaulti	ပုစဉ်းထိုးငှက်	LC	3	Mixed natural forest and orchard farm
	20	Little Green Bee-eater	Merops orientalis	ပုစဉ်းထိုးငှက်	LC	2	Natural forest

RAMPHASTIDAE: MEGALAIMINAE: Asian barbets	21	Lineated Barbet	Megalaima lineata	ဖိုးခေါင်းငှက်	LC	11	Mixed natural forest and orchard farm
	22	Coppersmith Barbet	Megalaima haemaccephala	၄က်ပန်းတိမ် <u></u>	LC	7	Mixed natural forest and orchard farm
	23	Blue-throated Barbet	Megalaima asiatica	-	LC	1	Mixed natural forest and orchard farm
PITTIDAE: Pittas	24	Hooded Pitta	Pitta sordida	တောင်ငုံး/ မြေငုံး	LC	1	Inside the village
ORIOLIDAE: Orioles & allies	25	Black-naped Oriole	Oriolus chinensis	ငှက်ဆနွင်းဝါ	LC	4	Mixed natural forest and orchard farm
AEGITHINIDAE: loras	26	Common lora	Aegithina tiphia	ရွှေပြည်စိုး	LC	4	Orchard farm, natural forest
DICRURIDAE: Drongos	27	Black Drongo	Dicrurus macrocercus	ငှက်တော်	LC	3	Natural forest
	28	Ashy Drongo	Dicrurus Ieucophaeus	၄က်လင်း <b>ြီး</b> စွဲ	LC	6	Natural forest, mixed natural forest and orchard farm
	29	Bronzed Drongo	Dicrurus aeneus	-	LC	1	Natural forest
	30	Lesser Racket-tailed Drongo	Dicrurus remifer	ငှက်တော်မြီးရှည်	LC	2	Natural forest

MONARCHIDAE: Monarchs, paradise- flycatchers & allies	31	Black-nape Monarch	Hypothymis azurea	စာမဲ	LC	1	Natural forest
CORVIDAE: Crows, nutcrackers, magpies, jays, treepies & allies	32	House Crow	Corvus splendens	ကျီးကန်း	LC	19	Inside the village
	33	Red-billed Blue Magpie	Urocissa erythrorhyncha	ငှက်တော်ပြာ/ ငှက်အောင်မ/ ငှက်စပ်	LC	5	Natural forest
LANIIDAE: Shrikes	34	Brown Shrike	Lanius cristatus	၄က်ဘီလူး	LC	6	Inside the village
NECTARINIIDAE: Sunbirds & spinderhunters	35	Brown-throated Sunbird	Anthreptes malacensis	ဝတ်ရည်စုပ်ငှက်	LC	1	Natural forest
	36	Van Hasselt's Sunbird	leptocoma brasiliana	ဝတ်ရည်စုပ်ငှက်	Not evaluated	1	Orchard farm
	37	Olive-backed Sunbird	Cinnyris jugularis	ဝတ်ရည်စုပ်ငှက်	LC	12	Orchard farm, mixed natural forest and orchard farm
	38	Crimson Sunbird	Aethopyga siparaja	ဝတ်ရည်စုပ်ငှက်	LC	2	Mixed natural forest and orchard farm
	39	Little Spiderhunter	Arachnothera Iongirostra	ပင့်ကူစားငှက်	LC	1	Natural forest
DICAEIDAE: Flowerpeckers	40	Scarlet-backed Flowerpecker	Dicaeum cruentatum		LC	8	Natural forest, mixed actual forest and orchard farm,

orchard farm

ESTRILDIDAE: LONCHURINAE: Java Sparrow, munias,	41	White-rumped Munia	Lonchura striata	စာဝတီး	LC	5	Natural forest, orchard farm
	42	Scaly-breasted Munia	Lonchura punctulata	စာဝတီး	LC	8	Orchard farm, natural forest
STURNIDAE: STURNINAE: Mynas, starlings & allies	43	Jungle Myna	Acridotheres fuscus	တောဆက်ရက်	LC	14	Orchard farm, mixed natural forest and orchard farm, natural forest
	44	Common Myna	Acridotheres tristis	ဆက်ရက်	LC	10	Inside the village
PASSERIDAE: Sparrows & allies	45	House Sparrow	Passer domesticus	အိမ်စာ	LC	15	Inside the village
	46	Eurasian Tree-Sparrow	Passer montanus	ပသျူးစာ	LC	11	Inside the village
TURDIDAE: Thrushes, cochoas, Grandala & allies	47	Chestnut-bellied Rock Thrush		-	LC	1	Information
MUSCICAPIDAE: SAXICOLINAE: Shortwings, robins, redstarts,	48	Pied Bushchat	Saxicola caprata	ငှက်ကျား/ လယ်ခြား	LC	1	Inside the village
	49	Eastern Stonechat	Saxicola maurus	-	Not evaluated	3	Inside the village

MUSCICAPIDAE: MUSCICAPINAE: Old World flycatchers & allies	50	Taiga Flycatcher	Ficedula albicilla	_	LC	1	Natural forest
	51	Oriental Magpie-Robin	Copsychus saularis	သပိတ်လွယ်	LC	2	Natural forest
	52	White-rumped Shama	Copsychus malabaricus	တောသားသပိတ်လွယ်/တဲသလိပ်ဆွယ်	LC	2	Natural forest
STENOSTIRIDAE: Canary-flycatchers & allies	53	Grey-headed Canary- Flycatcher	Culicicapa ceylonensis	-	LC	4	Natural forest
PYCNONOTIDAE: Bulbuls	54	Black-headed Bulbul	Pycnonotus atriceps	ဗွတ်	LC	2	Natural forest
	55	Black-crested Bulbul	Pycnonotus flaviventris	ဗွတ်	LC	34	Natural forest, mixed natural forest and orchard farm
	56	Stripe-throated Bulbul	Pycnonotus finlaysoni	ဗွတ်	LC	5	Mixed natural forest and orchard farm, natural forest
	57	Streak-eared Bulbul	Pycnonotus blanfordi	ဗွတ်	LC	9	mixed natural forest and orchard farm, natural forest
	58	Red-vented Bulbul	Pycnonotus cafer	ဗွတ်ဖင်နီ	LC	2	Natural

							forest
	59	Red-whiskered Bulbul	Pycnonotus jocosus	ဗွတ်ကလုံ	LC	2	Mixed natural forest and orchard farm
	60	Sooty-headed Bulbul	Pycnonotus aurigaster	ဗွတ်	LC	10	mixed natural forest and orchard farm, natural forest
PHYLLOSCOPIDAE: Seicercus & Phylloscopus warblers	61	Dusky Warbler	Phylloscopus fuscatus	-	LC	1	Natural forest
	62	Yellow-brown Warbler	Phylloscopus inornatus	-	LC	1	Natural forest
	63	Yellow-bellied Warbler	Abroscopus superciliaris	-	LC	1	Natural forest
	64	Two Barred Warbler	Phylloscopus plumbeitarsus	_	Not evaluated	2	Mixed natural forest and orchard farm, natural forest
TIMALIIDAE: Babblers	65	Pin-Striped Tit-Babbler	Macronus gularis	-	LC	3	Inside the village, natural forest
	66	Chestnut-capped Babbler	Timalia pileata	-	LC	1	Natural forest
	67	Puff-throated Babbler	Pellorneum ruficeps	-	LC	2	Natural forest

ACROCEPHALIDAE: Acrocephalus warblers & allies	68	Oriental Reed Warbler	Acrocrphalus orientalis	-	Not evaluated	2	Natual forest, inside the village
CISTICOLIDAE: Cisticolas, tailorbirds, prinias & allies	69	Common Tailor bird	Orthotomus sutorius	နှံပြည်စုပ်	LC	5	Natural forest, orchard farm

Annex (8): List of mammal species recorded in Kelatha Wildlife Sanctuary

Order	Family	No.	Common Name	Scientific Name	IUCN Status Version 3.1
Chiroptera	Petropodidae	1	Large Flying Fox	Pteropus vampyrus	NT
Pholidota	Manidae	2	Pangolin spp.	-	-
Primate	Lorisadae	3	Asian Slow Loris	Nycticebus bengalensis	VU
	Ceropithecidae	4	Long-tailed Macaque	Macaca fascicularis	LC
	Ceropithecidae	5	Northern Pig-tailed Macaque	Macaca leonine	VU
Carnivora	Mustelidae	6	Large-toothed Ferret- Badger	Melogale personata	DD
	Viverridae	7	Common Palm Civet	Paradoxurus hermaphroditus	LC
	Felidae	8	Cat spp.	-	-
Artiodactyla	Suidae	9	Eurasian Wild Pig	Sus scrofa	LC
	Tragulidae	10	Red Muntjac	Muntiacus muntjak	LC
	Cervidae	11	Sambur	Rusa unicolor	VU
Rodentia	Sciuridae	12	Black Giant squirrel	Ratufa bicolor	NT
	Sciuridae	13	Phayre's Squirrel	Callosciurus phayrei	LC
	Sciuridae	14	Indochinese Flying Squirrel	Hylopetes phayrei	LC
	Muridae	15	Polynesian Rat	Rattus exulans	LC
	Spalacidae	16	Horay Bamboo Rat	Rhizomys pruinosus	LC
	Hystricidae	17	Asiatic Brush-tailed Porcupine	Atherurus macrourus	LC

Note: NT=Near Threatened, UV=Vulnerable, DD= Data Deficient, LC=Least Concerned

Annex (9): List of Butterflies, Beetles, Dragonflies and Damselflies recorded in Kelatha Wildlife Sanctuary

Sr.No	Family Name	Common Name	Scientific Name	IUCN
31.110	(A):Butterflies	Common Name	Scientific Hame	Status
1	Papilionidae	Golden Bird wing	Troides aeacus	NE
2	Papilionidae	-	Atrophaneura zaleucus	NE
3	Papilionidae	Common Mormon	Papilio polytes	NE
4	Papilionidae	Common rose	Pachilioptera aristolochiae	NE
5	Papilionidae	Red Heren	Papilio helenus	NE
6	Papilionidae	-	Papilio hipponous	NE
7	Papilionidae	Great Mormon	Papilio memnon	NE
8	Papilionidae	Lime Butterfly	Papilio demoleus	NE
9	Papilionidae	Black and White Heren	Papilio nephelus	NE
10	Papilionidae	Common Jay	Graphium doson	NE
11	Papilionidae	-	Graphium evemon	NE
12	Papilionidae	Tiled Jay	Graphium agamemnon	NE
13	Papilionidae	-	Graphium arycles	NE
14	Papilionidae	Green Dragontail	Lamproptera meges	NE
15	Pieridae	Psyche	Leptosia nina	NE
16	Pieridae	Painted Jezebel	Delias hyparete	NE
17	Pieridae	Chocolate Albatross	Appias lyncida	NE
18	Pieridae	Yellow Orange Tip	Ixias pyrene	NE
19	Pieridae	Great Orange Tip	Hebomoia glaucippe	NE
20	Pieridae	Lemon Emigrant	Catopsilia pomona	NE
21	Pieridae	Malayan Wanderer	Pareronia valeria	NE
22	Pieridae	-	Eurema ada	NE
23	Pieridae	-	Eurema blanda	NE
24	Pieridae	Chocolate Grass Yellow	Eurema sari	NE
25	Pieridae	-	Eurema simulatrix	NE
26	Pieridae	Common Grass Yellow	Eurema hecabe	NE
27	Danaidae	Monarch Butterfly	Danaus genutia	NE
28	Danaidae	Yellow Glassy Tiger	Parantica aspasia	NE
29	Danaidae	Striped Blue Crow	Euploea mulciber	NE
30	Danaidae	-	Euploea klugii	NE
31	Danaidae	-	Euploea diocletianus	NE
32	Danaidae	-	Euploea aglea	NE
33	Danaidae	-	Euploea core	LC
34	Satyridae	-	Melanitis zitenius	NE
35	Satyridae	-	Melanitis phedima	NE
36	Satyridae	-	Lethe confuse	NE
37	Satyridae	-	Lethe verma	NE
38	Satyridae	-	Lethe vindhya	NE
39	Satyridae	-	Penthema darlisa	NE

40	Satyridae	-	Mycalesis visala	NE
41	Satyridae	-	Ypthima philomela	NE
42	Satyridae	-	Ypthima asterope	NE
43	Satyridae	-	Elymnias casiphone	NE
44	Nymphalidae	Common Leopard	Phalanta phalanta	NE
45	Nymphalidae	Lacewing	Cethosia biblis	NE
46	Nymphalidae	LemonPansy	Junonia lemonias	NE
47	Nymphalidae	Chocolate Soldier	Junonia iphita	NE
48	Nymphalidae	Peacock Pansy	Junonia almana	LC
49	Nymphalidae	Grey Pansy	Junonia atlites	NE
50	Nymphalidae	Egg fly	Hypolimnas anomala	NE
51	Nymphalidae	-	Pantoporia sandaka	NE
52	Nymphalidae	Malayan Oakleaf	Kallima limborgii	NE
53	Nymphalidae	Common Sailer	Neptis hylas	NE
54	Nymphalidae	Colour sergeant	Athyma nefte	NE
55	Nymphalidae	Klipper	Parthenos sylvia	NE
56	Nymphalidae	Knight	Lebadea martha	NE
57	Nymphalidae	Common Earl	Tanaecia julii	NE
58	Nymphalidae	-	Tanaecia flora	NE
59	Nymphalidae	-	Charaxes aristogiton	NE
60	Amathusiidae	Common Duffer	Discophora sondaica	NE
61	Lycaenidae	Long- banded Silverline	Spindasis lohita	NE
62	Lycaenidae	Common Imperial	Cheritra freja	LC
63	Lycaenidae	Common Posy	Drupadia ravindra	NE
64	Lycaenidae	-	Drupadia niasica	NE
65	Lycaenidae	-	Psolos fuligo	NE
66	Lycaenidae	Grand Imperial	Surendra vivarna	NE
67	Lycaenidae	-	Pseudocola deniadon	NE
68	Hesperiidae	-	Taractrocera archias	NE
69	Hesperiidae	Yellow Grass Dark	Taractrocera archias	NE
70	Hesperiidae	Fulvous Pied Flat	Pseudocoladenia ada	NE
71	Hesperiidae	Red Demon	Ancistroides armatus	NE
72	Hesperiidae	Indian Palm Bob	Suastus gremius	NE

Annex (9): List of Butterflies, Beetles, Dragonflies and Damselflies recorded in Kelatha Wildlife Sanctuary

	Family Name			IUCN
Sr.No	(B):Beetles	Common Name	Scientific Name	Status
1	Cocinellidae	Lady bug beetle	Cycloneda munda	NE
2	Melyridae	Soft-wing flower Beetle	Hypebaeus sp.	NE
3	Galerucinae	Flea beetle	Parchicola sp.	NE
4	Cerambycidae	Long horn Beetle	Xylotrechus colonus	NE
5	Elateridae	Click Beetle	Ctenicera divaricate	NE
6	Burprestidae	Burprestid Beetle	Acmoedera tubulus	NE
7	Carabidae	Violet Ground Beetle	Carabus violaecus	NE
8	Carabidae	Ground Beetle	Amora oulica	NE
9	Cicinelidae	Tiger Beetle	Cicindela sp.	NE
10	Cassilidae	Tortoise Beetle	Chariodatella sp.	NE
11	Lucanidae	Stag Beetle(caterpillar)	Lucanus cervus	NE
12	Criocerinae	Shining Leaf Beetle	Neolema sexpunctata	NE

	Family Name				
Sr.No	(C):Dragonflies and Damselflies	Common Name	Scientific Name	IUCN Status	
1 Libellulidae		-	Diplacodes nebulosa	NE	
2	Libellulidae	-	Neurothemis tulia	NE	
3	Libellulidae	-	Orthetrum triangulare	NE	
4	Libellulidae	-	Tholymis tillarga	NE	
<b>5</b> Petaluridae		-	Agriocemis sp.	NE	
6	Petaluridae	-	Calicnemia imitans		

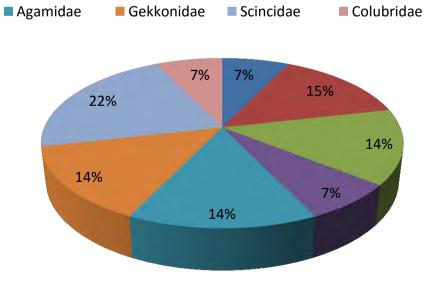
Annex (10): List of herpetofauna species found in Kelatha Wildlife Sanctuary

Sr.No	Family Name	Common Name	Scientific Name	Population	IUCN Status
1	Bufonidae	Asian Black-spined Toad	Duttaphrynus melanostictus	2	LC
2	Dicroglossidae	Paddy Frog	Fejervarya limnocharis	1	LC
3	Dicroglossidae	Common Floating Frog	Occidozyga lima	3	LC
4	Microhylidae	Asian Painted Frog	Kaloula pulchra	1	-
5	Microhylidae	Ornate Narrow- mouthed Frog	Microhyla ornata	10	LC
6	Ranidae	Long-toed Slender Frog	Hylarana macrodactyla	+	LC
7	Agamidae	Garden Fence Lizard	Calotes veriscolor	9	LC
8	Agamidae	Narrow-lined Flying Lizard	Draco taeniopterus	7	Not Evaluated
9	Gekkonidae	Tokay Gecko	Gekko gecko	3	Not Evaluated
10	Gekkonidae	Asian House Gecko	Hemidactylus frenatus	1	-
11	Scincidae	Common Sun Skink	Eutropis multifasciata	12	-
12	Scincidae	Little Ground Skink	Eutropis macularia	10	-
13	Scincidae	Forest Skink	Sphenomorphus maculatus	+	Not Evaluated
14	Colubridae	Many-spotted Cat Snake	Boiga multomaculata	1	NT

Note: (+)=common

■ Bufonidae

Species composition for each family of herpetofauna found in Keletha Wildlife Sanctuary



■ Dicroglossidae ■ Microhylidae ■ Ranidae

Annex (11): List of tree species recorded in Kelatha Wildlife Sanctuary (Monasteries, Orchard, Natural Forest and Mixed Orchard+ Natural Forest)

Sr. No				Species Po	pulation		Total	Remark
140	Local Name	Scientific Name	Monastery	Orchard	Natural Forest	Mixed Orchard + Natural Forest		
1	Anan-bo	Crypteronia paniculata	23	2	4	1	30	
2	Arthaw-ka	Polyalthia longifolia	-	1	-	-	1	
3	Aseik	Antiaris toxicaria	1	-	-	-	1	
4	Balsa	Ochroma pyramidale	4	-	-	-	4	
5	Banda	Terminalia catappa	4	-	-	-	4	
6	Bamaw	Elaeocarpus wallichii	-	-	-	2	2	
7	Bawdi-nyaung	Ficus religiosa	4	-	-	-	4	
8	Bawzagaing	Leucaena leucocephala	6	-	-	-	6	
9	Bonmeza	Albizia chinensis	2	-	1	-	3	
10	Danyin	Abarema bigemina	105	12	20	22	159	
11	Dan-da-lun	Moringa oleifera	154	24	-	-	178	
12	Duyin	Durio zibethinus	63	3	1	29	96	
13	Gangaw	Mesua ferrea	11	-	-	-	11	
14	Gwe	Spondias mangifera	5	-	-	-	5	
15	Hmangu	Pygeum anomalum	-	-	2	2	4	
16	Ka-aung	Ficus oligodon	-	-	-	1	1	
17	Kadiba	Diospyros discolor	1	-	-	-	1	
18	Kanazo	Baccaurea flaccida	15	6	11	2	34	
19	Kanyin	Dipterocarpus alatus	1	-	-	-	1	
20	Kara-way	Cinnamomum inunctum	1	-	-	-	1	
21	Khayay	Mimusops elengi	2	-	-	-	2	

22	Kinbilin	Antidesma velutinum	-	-	1	-	1	
23	Kokko	Albizia lebbek	1	-	-	-	1	
24	Kyaung-sha	Oroxylum indicum	-	-	-	2	2	
25	Kyetmauk	Nephelium lappceum	13	5	-	-	18	
26	Kyetyo	Vitex canescens	2	1	4	-	7	
27	Kyi-pin	Barringtonia cymosa	22	10	24	12	68	
28	Kyun	Tectona grandis	305	21	-	-	326	
29	Kywe-danyin	Helicia excelsa	17	4	28	9	58	
30	Letpan	Bombax ceiba	2	-	-	-	2	
31	Lon-mani-ingyin	Shorea robusta	7	-	-	-	7	
32	Magyi	Tamarindus indica	4	-	-	-	4	
33	Mahogany	Swietenia macrophylla	270	-	-	-	270	
34	Mani-awga	Corallia brachiata	14	2	4	3	23	
35	Ma-u-kadon	Nauclea orientalis	-	-	-	1	1	
36	Ma-u-lat-tan-she	Anthocephalus morindaefolius	-	1	1	-	2	
37	Mayan	Bouea burmanica	164	35	1	19	219	
38	Mingut	Garcinia mangostana	11	-	-	1	12	
39	Mot	Helicia robusta	2	-	-	-	2	
40	Myauk-lok	Artocarpus lakoocha	7	-	6	1	14	
41	Mya-yar	Microcos paniculata	55	3	6	5	69	
42	Nabe	Lannea coromandelica	-	-	-	1	1	
43	Nagye	Pterospermum semisagittatum	1	-	14	-	15	
44	Nasha-gyi	Cinnamomum nitidum		-	1	-	1	
45	Natha-ni	Pterocarpus santalinus	8	-	-	-	8	
46	Natthami	Saraca lobbiana	3	-	-	-	3	
47	Ngu	Cassia fistula	3	-	-	-	3	
48	Nyaung-pan	Ficus glabella	2	2	-	2	6	
49	Ohn	Cocos nucifera	71	-	-	-	71	

50	Okhne	Streblus asper	4	-	-	-	4	
51	Okshit	Aegle marmelos	2	-	-	-	2	
52	Pan-padauk	Pterocarpus indicus	1	-	-	-	1	
53	Peinne	Artocarpus heterophyllus	172	3	11	23	209	
54	Phet-than	Heterophragma adenophylla	68	2	11	14	95	
55	Phet-wun	Macaranga denticulata	7	3	6	2	18	
56	Pinle-kathit	Erythrina variegata	3	-	-	-	3	
57	Pon-nyet	Calophyllum inophyllum	3	-	-	-	3	
58	Pyinkado	Xylia xylocarpa	-	1	1	-	2	
59	Pyinma	Lagerstroemia speciosa	10	1	1	1	13	
60	Pyinma-ywet-gyi	Lagerstroemia macrocarpa	5	-	-	-	5	
61	Sanse	Linociera terniflora	1	-	-	-	1	
62	Saukyo	Ilex umbellulata	3	-	1	-	4	
63	Seik-che	Bridelia ovata	1	3	2	1	7	
64	Sha	Acacia catechu	-	1	-	4	5	
65	Sit	Albiza procera	2	1	1	2	6	
66	Swe-daw	Bauhinia acuminata	1	1	-	-	2	
67	Taung-htan	Livistona rotundifolia	5	1	-	-	6	
68	Taung-mayo	Alstonia scholaris	7	1	-	-	8	
69	Taung-peinne	Artocarpus chaplasha	4	-	-	4	8	
70	Taung-tamar	Cedrela serrata	3	-	-	3	6	
71	Taung-thale	Garcinia cowa	3	1	-	1	5	
72	Taung-thayet	Irvingia oliveri	4	1	8	2	15	
73	Taw-kyet-mauk	Acilepis squarrosa	7	-	4	-	11	
74	Taw-thabye	Syzygium fruticosum	7	7	1	2	17	
75	Thabye-gyi	Syzygium thumra	2	-	2	-	4	
76	Thabye-ni	Syzygium zeylanicum	-	-	-	1	1	
77	Thaphan	Ficus glomerata	1	3	-	2	6	

78	Thayet	Mangifera indica	101	4	-	3	108	
79	Thetyin	Croton robustus	-	-	1	-	1	
80	Thetyin-gyi	Croton wallichii	-	-	-	1	1	
81	Thingan	Hopea helferi	35	4	3	34	76	
82	Thit-cha	Lithocarpus grandifolia	-	-	2	9	11	
83	Thit-kado	Toona ciliata	5	-	2	-	7	
84	Thit-mae		-	-	19	9	28	Unidentified
85	Thitmin-po	Podocarpus neriifolius	1	-	-	-	1	
86	Thit-ni	Manilkara littoralis	1	1	2	2	6	
87	Thitpok	Tetrameles nudiflora	2	2	1	-	5	
88	Thitsi	Melanorrhoea usitata	2	-	-	-	2	
89	Thitto	Sandoricum koetjape	16	10	3	4	33	
90	U-ca-lit	Euclyptus camaldulensis	4	-	-	-	4	
91	Wet-thitcha	Lithocarpus wrayi	7	1	-	1	9	
92	Rubber	Hevea brasiliensis	705	2	6	2	715	
93	Yemane	Gmelina arborea	8	2	1	2	13	
94	Ye-thaphan	Ficus glomerata	5	-	-	-	5	
95	Yingat	Gardenia sootepensis	2	-	1	1	4	
96	Zi	Ziziphus jujuba	2	1	-	-	3	
97	Zibyu	Emblica officinalis	6	1	-	1	8	
98	Zin-byun	Dillenia paviflora	-	-	1	1	2	
	Total		2614	190	220	247	3271	

Annex (12): List of commercially marketed fruits and leaves from Kelatha Wildlife Sanctuary

Sr.No	Myanmar Name	Common English Name	Scientific Name	IUCN Status	Remarks
1	Duyin	Durian	Durio zibethinus	Not Listed	All fruits
2	Kyetmauk	Rambutan	Nephelium lappaceum	LC	are
3	Thayet	Mango	Mangifera indicia	DD	marketed
4	Mayan	Marian	Bouea burminica	Not Listed	to Yangon
5	Peinne	Indian jack fruit	Artocarpus hetrophyllus	Not Listed	and Kyaikhto
6	Mingut	Mangostean	Garcinia mangostana	Not Listed	as fresh
7	Nget Pyaw	Banana	Musa sapietum	Not Listed	fruits and
8	Kanazoe	Burmease grape	Baccaurea sapida	Not Listed	preserved
9	Nanat	Pine apple	Ananas sativa	Not Listed	delicacy.
10	Thit-to	-	Sandoricum hoetjape	Not Listed	
11	Dan Tha Lon	Drum-stick	Moringa oleifera	Not Listed	
12	Danyin	Soap bark	Pithecellobium labatum	Not Listed	
13	Kadut	Fig tree	Ficus cunia	Not Listed	
14	Kun Thi	Betel nut	Areca catechu	Not Listed	
15	Kun Ywet	Betel vine	Piper betel	Not Listed	
16	Ohn Thi	Coconut	Cocos nucifera	Not Listed	
17	Sindon manwe	Heart-leaved moon seed	Tinospora coedifolia	Not Listed	
18	Kywe-gaw	Pummelo	Citrus grandis	Not Listed	
19	Tea leaves	-	Camella thea	Not Listed	
20	Taung-htan leaves	-	Livistona specivsa	Not Listed	

Note: NE=Not Evaluated, DD= Data Deficient, LC=Least Concern

#### References:

#### **ORNITHOLOGY**

CITES, 2013.Convention on International Trade in Endangered Species of Wild Fauna and Flora, Appendices I, II and III.

https://myanmarbiodiversity.org/key-biodiversity-areas/

Istituto Oikos & BANCA. 2011. Myanmar Protected Areas, context, current status and challenges.

IUCN. 2015-4. IUCN Red List of Threatened Species. Version 2015.4 (Online). Available: www.iucnrelist.org.

Robson, C. 2015. A Field Guide to the Birds of Thailand and South-east Asia.

#### **ENTOMOLOGY**

CITES, 2013. Convention on International Trade in Endangered Species of Wild Fauna and Flora, Appendices I, II and III.

IUCN. 2015-4. IUCN Red List of Threatened Species. Version 2015.4 (Online). Available: www.iucnrelist.org.

Kehimkar, I. 2013. The book of indian butterflies. Published by Bombay natural history society. pp. 497

Kinyon, S. 2004. An illustrated checklist for the butterflies of Myanmar .Zoology Department of Yangon University.

Mimeograph for the Forestry Department of Bago region (2003). (Personal communication).

Singh, A, P. Butterflies of India. Printed in India (2011). pp. 183

Laurence G. Kirton, A Naturalist's Guild to the Butterflies of Thailand and Southeast Asia.

Martin walters, The complete illustrated world encyclopedia of insects.

#### **HERPETOLOGY**

Chan-ard, T.2003. A photographic guide to Amphibian in Thailand. Se-education Public Company Limited. Thailand. pp 176.

CITES, 2015.Convention on International Trade in Endangered Species of Wild Fauna and Flora, Appendices I, II and III.

Cox, M.J, Dijk, P.P.V, Nabhitabhata, J and Thirakhupt, K.2006.A photographic guide to Snakes and other Reptiles of Thailand and South-East Asia. Asia books Co., Ltd. Thailand.

Das, I.2010. A field guide to the Reptiles of Thailand & South-East Asia. Asia books Co., Ltd. Thailand. pp 376.

IUCN. 2015. IUCN Red List of Threatened Species. Version 2015.3 (Online). Available: www.iucnrelist.org.

Kalyar, Platt. S. G, Win Ko Ko, Khin Myo Myo, Kyaw Moe and Me Me Soe.2012. Photographic guide to the freshwater Turtles and Tortoises of Myanmar. Turtle Conservation Team for Educational Purposes.pp 54.

#### **MAMMALOGY**

John W. K. Parr., U Tin Than., 2000 . A Field guide to the Large Mammals of Myanmar. Yon Kyi Chat Sarpe Publisher, Myanmar, 274 pp.

Bhushan, B., Fry, G., Hibi, A,. Mundkur, T., Prawiradilaga, D. M., Sonobe, K., Usui, S., Taniguchi, T. 1993. *A Field guide to the water birds of Asia*. The Wuld Bird Society Publisher, Japan, 224 pp.

IUCN 2015. *The IUCN Red List of Threatened Species. Version 2015.2.* < <u>www.iucnredlist.org</u>>. Downloaded on **03 September 2015.** 

#### **FLORA**

Kress.W.J, DeFilipps.R.A, Farr.E, Kyi, Y.Y (2003). Checklist of the Trees, Shrubs, Herbs, and Climbers of Myanmar, *Department of Systematic Biology-Botany National Museum of Natural History Washington, DC.* 

Flora of British India Vol.II by Sir.J.D.Hooker (1879).

Trees, Shrubs, Herbs and Principal Climbers, etc. by Mr. Hundly and U Chit Ko Ko (1961).

# Group meeting at BANCA base camp (Thein Ngu)







Survey members



Meeting and discussion at Winka Village

## Socio - Survey



Recording information data at Taunggyi



Discussion with people at Taung Zun



Meetin with people at Kyibin




Interviewing people at Taungalay

#### Birds



#### Insects



## Reptiles and Amphibians



#### Mammals





Flying Foxes

Long-tailed mecaque









Pacific Rat

## Flora



## Fruits and Leaves




### Produce of Kelatha




## Threats

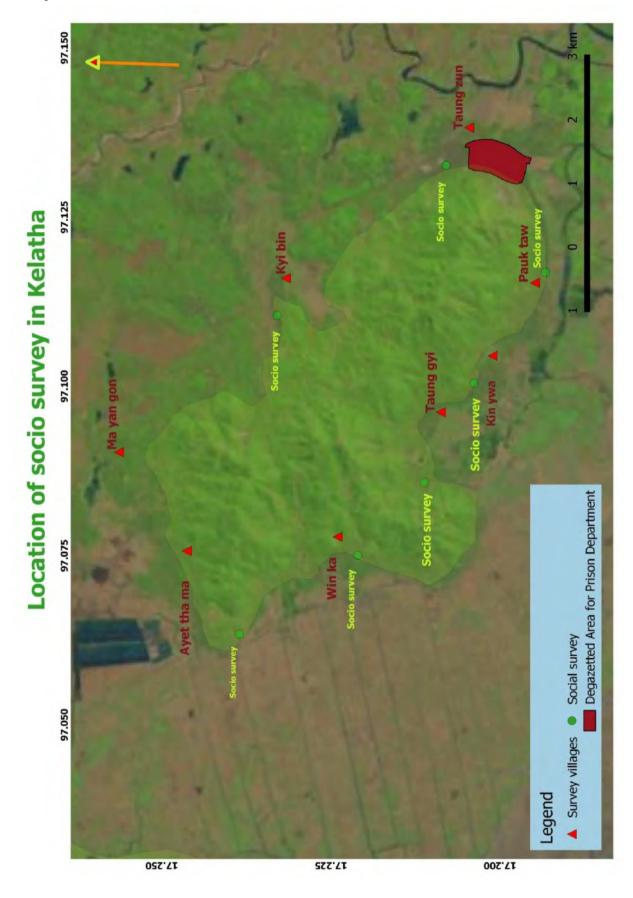


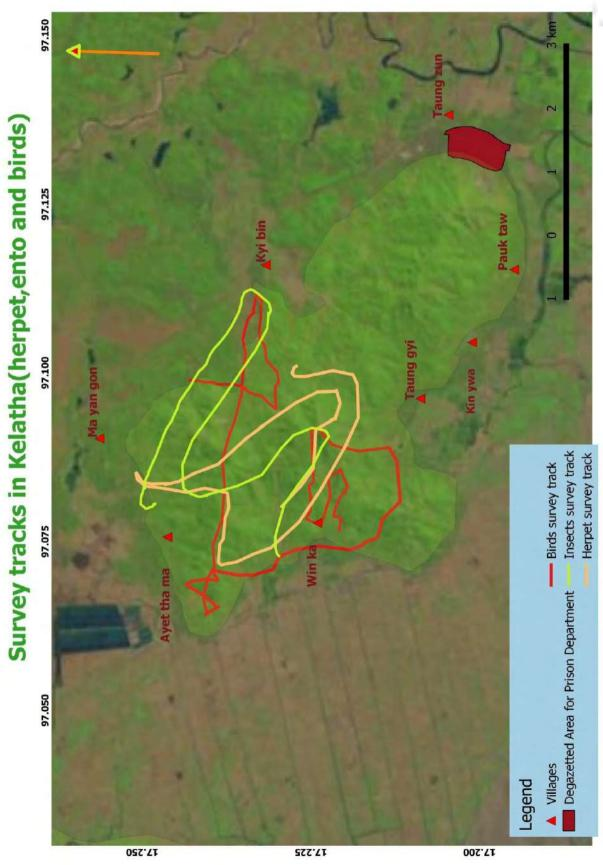
## Archiological Finds

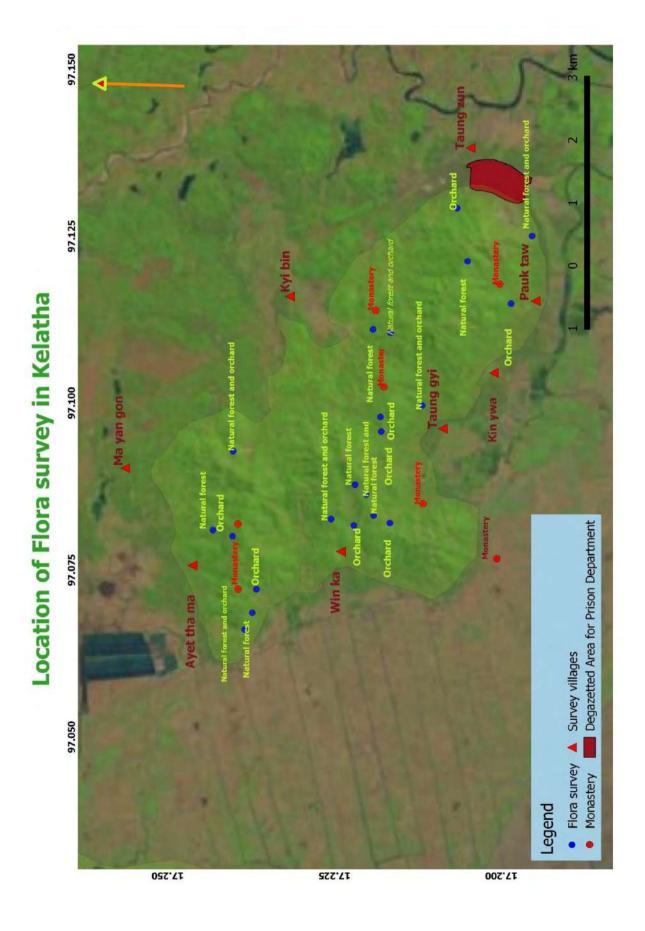


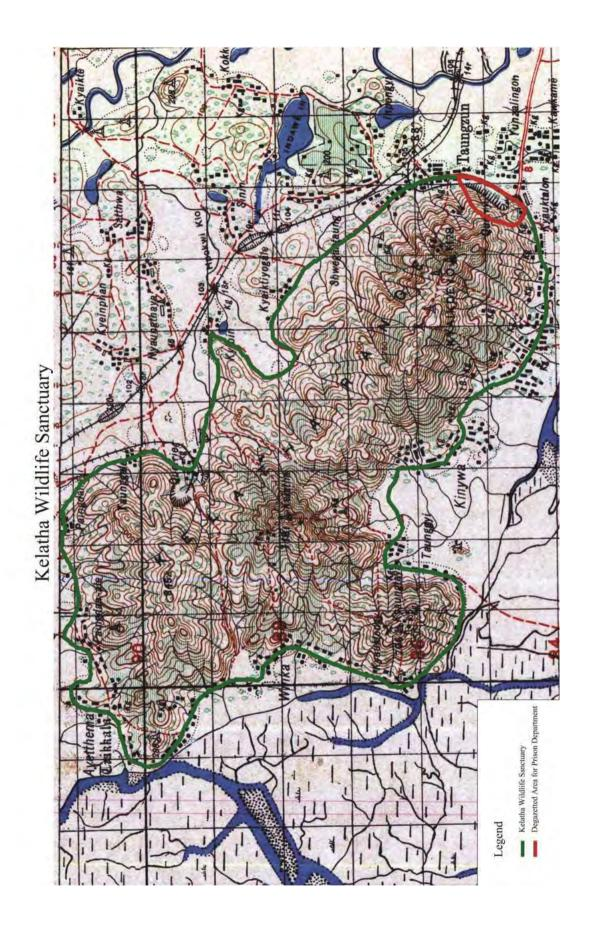
# Perennial springs of Winka













"Kelatha Forever" or (Kelatha Htawara)



